RESEARCH ARTICLE



# Mapping the expansion of coyotes (Canis latrans) across North and Central America

James W. Hody<sup>1</sup>, Roland Kays<sup>1,2</sup>

North Carolina State University, Department of Forestry and Environmental Resources, 2800 Faucette Drive, Raleigh, NC, USA 27607 **2** North Carolina Museum of Natural Sciences, Nature Research Center, 9 West Jones Street, Raleigh, NC, USA 27601

Corresponding author: Roland Kays (rwkays@ncsu.edu)

Academic editor: E. Eizirik   Received 21 July 2017   Accepted 30 March 2018   1	Published 22 May 2018
http://zoobank.org/2D6125FB-10FA-435F-A431-A4B3ECE78836	

**Citation:** Hody JW, Kays R (2018) Mapping the expansion of coyotes (*Canis latrans*) across North and Central America. ZooKeys 759: 81–97. https://doi.org/10.3897/zookeys.759.15149

#### Abstract

The geographic distribution of coyotes (Canis latrans) has dramatically expanded since 1900, spreading across much of North America in a period when most other mammal species have been declining. Although this considerable expansion has been well documented at the state/provincial scale, continentwide descriptions of coyote spread have portrayed conflicting distributions for coyotes prior to the 1900s, with popularly referenced anecdotal accounts showing them restricted to the great plains, and more obscure, but data-rich accounts suggesting they ranged across the arid west. To provide a scientifically credible map of the coyote's historical range (10,000-300 BP) and describe their range expansion from 1900 to 2016, we synthesized archaeological and fossil records, museum specimens, peer-reviewed reports, and records from wildlife management agencies. Museum specimens confirm that covotes have been present in the arid west and California throughout the Holocene, well before European colonization. Their range in the late 1800s was undistinguishable from earlier periods, and matched the distribution of non-forest habitat in the region. Coyote expansion began around 1900 as they moved north into taiga forests, east into deciduous forests, west into costal temperate rain forests, and south into tropical rainforests. Forest fragmentation and the extirpation of larger predators probably enabled these expansions. In addition, hybridization with wolves (C. lupus, C. lycaon, and/or C. rufus) and/or domestic dogs has been documented in the east, and suspected in the south. Our detailed account of the original range of coyotes and their subsequent expansion provides the core description of a large scale ecological experiment that can help us better understand the predator-prey interactions, as well as evolution through hybridization.

Copyright James W. Hody, Roland Kays. This is an open access article distributed under the terms of the Creative Commons Attribution License (CC BY 4.0), which permits unrestricted use, distribution, and reproduction in any medium, provided the original author and source are credited.

#### **Keywords**

coyote, Canis latrans, range expansion, museum records, FAUNMAP, VertNet, historical ecology, Holocene

# Introduction

During the past century, coyotes have undergone a dramatic range expansion across much of North and Central America. Previously restricted to the western two-thirds of North America, the species now occurs across most of the continent, from the Atlantic to the Pacific seaboard and from Alaska to Panama (Macdonald and Sillero-Zubiri 2004). Despite widespread management as a pest species (Andelt 1987, Knowlton et al. 1999), coyotes have nevertheless expanded their geographic range by an estimated 40% since the 1950s, at least twice as much any other North American carnivore during the same time period (Laliberte and Ripple 2004).

Various interacting factors are thought to have contributed to coyotes' rapid expansion in North America. First, extirpation of apex predators likely helped coyotes expand by reducing predation risk and allowing coyotes to expand their niche to larger prey. Specifically, the extirpation of wolves (C. lupus, C. rufus, and/or C. lycaon) and cougar (Puma concolor) across most of eastern North America, and the decline of cougar and jaguar (Panthera onca) in Central America probably set the stage for covote colonization (Bekoff and Gese 2003, Berger and Gese 2007, Cove et al. 2012, Méndez-Carvajal and Moreno 2014). Second, conversion of once-forested landscapes to agricultural landscapes in eastern North America and Central America likely facilitated coyote expansion by creating suitable coyote habitat in areas that were previously unsuitable (Vaughan 1983, Parker 1995, Macdonald and Sillero-Zubiri 2004). The expansion of coyotes into western Canada and Alaska has been attributed to the creation of new human settlements during gold rushes in the late 1880s (Gier 1975, Moore and Parker 1992), although this explanation has not been critically tested. Additionally, hybridization of coyotes with wolves and domestic dogs in eastern North America introduced new genotypes that may have promoted colonization and survival in eastern habitats (Kays et al. 2010, VonHoldt et al. 2011, Thornton and Murray 2014). Coyotes expanding into the southeastern United States likewise bear evidence of introgression from dogs (Adams et al. 2003). There is currently no evidence of coyote hybridization with dogs or wolves in the northwestern flank of their expansion, but coyotes moving into Central America are suspected to be hybridizing with dogs based on morphological characters (Cove et al. 2012, Hody 2016).

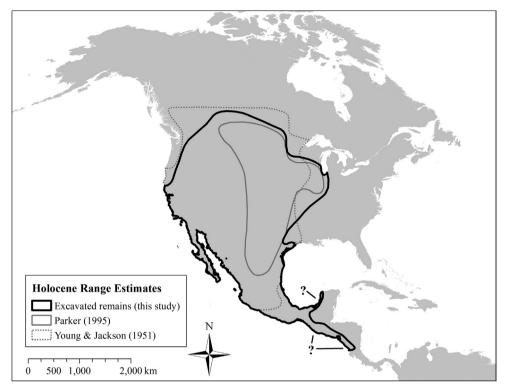
This ongoing range expansion poses an excellent case study in community ecology and acclimation or adaptation in the Anthropocene, and also presents a new challenge for conservation, as the ecological implications of spreading coyotes are still largely unknown. Coyotes may represent a new top predator in eastern North America and other parts of the continent, with cascading effects on predator communities and disease dynamics (Gompper 2002, Levi et al. 2012). Likewise, the recent arrival of coyotes in Panama may position them to colonize South America, with unknown implications for tropical ecosystems (Hidalgo-Mihart et al. 2004, Méndez-Carvajal and Moreno 2014, Hody 2016). Rigorously testing the causes and consequences of coyote range expansion requires an accurate historical context for where the species previously occurred. However, current accounts of coyote distribution suffer from two major problems.

First, the historic distribution of coyotes prior to the westward expansion of European settlers in the 1800s has recently been confused in the literature. This confusion is largely due to misinterpretation of a figure from Moore and Parker (1992) and Parker (1995). In these publications, the authors provide a general depiction of historical coyote ranges before and after European colonization of North America. In contrast to the authors' detailed written descriptions of subsequent coyote range expansion in eastern North America, these continent-wide maps were conceptual illustrations of an existing historical narrative and did not assess actual coyote occurrence data. More accurate coyote range maps have been published in the past (e.g., Young and Jackson 1951, Nowak 1978, 1979), but the Parker (1995) map has recently been reproduced as accurate description of coyote range expansion in the scientific and popular literature (e.g. Levy 2012).

In this popular narrative, coyotes were restricted to true prairie ecosystems prior to European settlement (Figure 1), bounded between the Mississippi River and the Rocky Mountains from southern Canada to central Mexico (Moore and Parker 1992, Parker 1995). The extirpation of wolves and land conversion by Europeans then presumably allowed a westward expansion of coyotes in the late 1800s, followed by a series of eastern expansions during the 1900s (Moore and Parker 1992, Parker 1995, Levy 2012).

However, range maps based on physical evidence (Nowak 1978, 1979), historical accounts, and coyote specimens in California suggests a wider western distribution. Grinnell et al. (1937) indicated that coyotes occurred in California well before European settlement, with the exception of a few heavily forested counties along the northern California seacoast, which coyotes colonized during the early 1900s. Numerous accounts by Native Americans and early European colonists confirm the presence of coyotes in California, as do zooarchaeological remains (e.g., Young and Jackson 1951 and references therein). Moreover, the genetic structure of Californian coyote populations suggest that they occurred in the area well before European colonization (Sacks et al. 2004), contradicting the hypothesis of a recent westward expansion.

Additionally, the original northern and southern range limits of coyotes remain uncertain in both narratives (Nowak 1978, Moore and Parker 1992). In Alaska and northern Canada, authors have debated whether coyotes historically occurred in low densities, arrived during the 1880s, or arrived during the 1900s (Nowak 1978, Parker 1995, MacDonald and Cook 2009). The original southern extent of coyote range has been similarly controversial. Fossil evidence confirms that coyotes were present in the Yucatán Peninsula and northwestern Costa Rica during the Pleistocene (Lucas et al. 1997, Arroyo-Cabrales and Alvarez 2003), but their southern distribution after late-Pleistocene climatic changes is less clear. In their seminal work on coyote ecology, Young and Jackson (1951) suggested that coyotes only recently colonized Central America, although the written accounts of coyote-like canids in the 1500s and late 1800s provide anecdotal evidence otherwise (Monge-Nájera and Morera Brenes 1987, Hidalgo-Mihart et al. 2004). Pre-Columbian coyote remains have also been found



**Figure 1.** Comparison of Holocene coyote range maps, pre-expansion. Fossil and zooarchaeological remains suggest that coyotes were distributed throughout western North America prior to European colonization, contrary to widely-cited accounts (e.g., Parker 1995).

in at least two sites in the Yucatán Peninsula, lending credibility to this hypothesis (Hidalgo-Mihart et al. 2004). Overall, the historical distribution of coyotes during the Holocene remains poorly characterized and warrants reexamination.

A second problem with existing large-scale accounts of coyote range is that the recent expansion of coyotes has been coarsely described, without clear spatiotemporal detail. Maps are typically offered without citing reference material, and with few, widely scattered time intervals. Consolidating and improving continent-wide descriptions of coyote range expansion would facilitate testing hypotheses about their effects on newly colonized ecosystems.

Fortunately, coyotes are well represented in museum collections, having been hunted extensively due to their abundance and widespread reputation as a nuisance species. Furthermore, coyotes are also well represented in the fossil and zooarchaeological record, allowing inferences about their distribution several thousand years ago. We compiled museum records from recent biological surveys, fossil and zooarchaeological collections, peer-reviewed literature, and management agency reports to characterize the historical distribution of coyotes prior to European settlement and catalogue their expansion decade-by-decade from 1900 to 2016.

# **Materials and methods**

We compiled coyote occurrences from two data repositories: VertNet (Constable et al. 2010) and the Quaternary Faunal Mapping Project, FAUNMAP (Graham and Lundelius 2010). These repositories allow ecological inferences at two different time-scales. FAUNMAP documents fossil and zooarchaeological coyote remains (hereafter, "excavated remains") throughout the Quaternary period, providing occurrence records across deep time scales. Conversely, VertNet documents coyote specimens collected during biological surveys of live animals (e.g., skins, skeletons, taxidermy animals, tissue samples; hereafter, "preserved specimens") and allows inferences about the distribution of coyotes from the mid-1800s through the present. Both data sources provide spatially and temporally referenced coyote occurrences across North America, collectively documenting their distribution over the past 10,000 years.

For our query in FAUNMAP, we searched for excavated remains of coyotes (*Canis latrans*) from the Holocene epoch (10,000-0 years before present, BP). Taxonomically modern coyotes (*C. latrans*) also occurred in the late Pleistocene, but biomes and faunal assemblages present in North America at the time drastically differed from those of the Holocene (Van Valkenburgh and Hertel 1993, Williams et al. 2004), with measurable effects on the ecological niche of the coyote itself (Meachen and Samuels 2012, Meachen et al. 2014, Pardi and Smith 2016). We therefore focus on their Holocene distribution, considering their Pleistocene range a separate but closely related topic.

Our query in VertNet considered preserved specimens of coyotes (*Canis latrans*), coydogs (*C. latrans* × *familiaris*), and coywolves (*C. latrans* × *lycaon/lupus/rufus*) that were collected during 1850–2016. We restricted our query to records that included information about the year and location where the specimen was collected. For quality control reasons, we only considered specimens that included georeferenced point coordinates or enough locality information to reference the data to a specific county. Coyote records from Mexico collected between 1850–1899 were retained as an exception to this rule, because more precise data were not available. In these cases, we allowed records that were referenced to at least a state-level.

In addition to these specimen records, we also compiled first-occurrence records and fossil records of coyotes from peer-reviewed literature and reports by state wildlife management agencies (references listed in Suppl. material 1). For first-occurrence records, we favored observations that were associated with either physical specimens (e.g. from hunters and trappers) or archived photographs (e.g., from camera traps) wherever possible, although we also considered other reputable first-hand accounts in areas where data were sparse. These records proved particularly valuable in defining the expansion of coyotes in Central America and the southeastern United States. For fossil and zooarchaeological records, we searched peer-reviewed reports of excavated coyote remains from Mexico and Central America, dated to 10,000–300 years BP. These records supplement FAUNMAP, the spatial coverage of which is limited to the United States and Canada. Since fewer records of excavated remains are available for this region, it is more difficult to clearly define the southernmost historical limit of coyotes. However, these records provide some indication of the Holocene distribution of coyotes in Central America. Other types of data (e.g., Native American folklore, narrative accounts of European settlers) might further elucidate the historical range of coyotes. However, we restricted our inferences in this study to physical specimens, scientific literature, and management agency records, which can be more readily referenced to a specific spatial location and time interval. All the raw coyote occurrence data are available through Data Dryad (http://doi:10.5061/dryad.1qp358p).

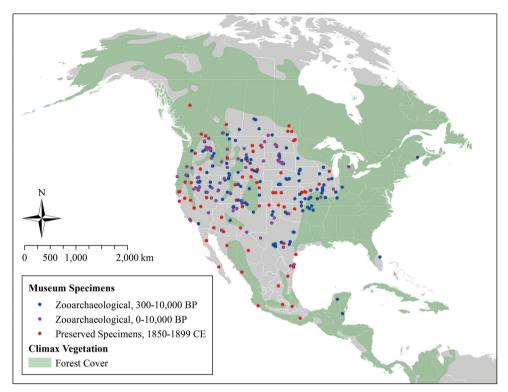
We used these datasets to create two maps. First, we sought to clarify the Holocene distribution of coyotes before large-scale settlement by Europeans using FAUN-MAP and a subset of the VertNet data (collected 1850–1899). We also identify which FAUNMAP records had a known minimum age >300 BP to permit stronger inference. Second, we used data from VertNet, peer-reviewed literature, and state management agencies to develop a highly detailed map of 20<sup>th</sup> century coyote range expansion at 10-year intervals. In both cases, we approximated range boundaries for each historical period (Holocene, 1900, 1910, etc.) by manually constructing polygons around occurrence records from the corresponding time interval.

During the 20<sup>th</sup> century, coyotes were occasionally brought into areas by hunters and trappers prior to natural expansion into the area (Parker 1995). These introductions produced isolated coyote records ahead of the colonizing front, but coyote populations in these areas usually did not persist (Fener et al. 2005, Kays et al. 2010). To avoid including these populations in our analysis, we excluded extreme spatial outliers from our distribution map (e.g., an isolated record might be omitted if it occurred in an area with known historical introductions and no neighboring records occurred within 500 km for many years).

In the Holocene figure, we also displayed coarse approximations of potential forest cover based on Ramankutty and Foley (2010). We included this layer to visually illustrate the spatial distribution of historical coyote specimens in relation to dominant land cover types. We defined potential forest cover as areas where tropical, temperate, or boreal forests would have occurred in the area based on large-scale estimates by Ramankutty and Foley (2010). We caution that the historical extent of forest cover in North and Central America contracted and expanded considerably prior to European contact due to the agriculture activities, settlement building, and land burning practices of Pre-Columbian civilizations (Denevan 1992, Kimmerer and Lake 2001, Cook et al. 2012). Thus, potential forest cover should not be interpreted as a literal, static depiction of American land cover throughout the Holocene. Instead, it should be interpreted as a general index for areas where forest cover frequently or intermittently occurred over several thousand years.

## Results

Our query in FAUNMAP yielded 347 records from the United States and Canada with specific data on the minimum and maximum age of the coyote remains. These were distributed between the Pacific Ocean and the Mississippi River, with the exception of two spatial outliers occurring in New Brunswick, Canada and Florida, USA



**Figure 2.** Historical distribution of coyotes from 10,000 years before present (BP) to 1899. Zooarchaeological (FAUNMAP) records document the distribution of coyotes during the Holocene (0–10,000 BP).

(Figure 2). It is possible that these two records reflect a more widespread eastern distribution of coyotes in the Holocene. However, we find it more likely that they reflect misidentified remains of related *Canis* sp.

Our query in VertNet yielded 12,319 records of coyotes and coyote hybrids from North and Central America, providing specimen-vouchered coyote occurrences from 1850-2016. Among these records, 4,949 were already georeferenced, and an additional 3,523 records had sufficient locality information to reference the data to individual counties or corresponding political units. An additional 3,747 records could only be referenced to the state- or province-level. We retained such occurrence records for Mexico to address the dearth of available data prior to 1900, but omitted these records elsewhere due to the availability of higher-quality county-level data. Only 100 records had no useable locality information.

## Holocene distribution (10,000 BP-1899)

The spatial distribution of coyote specimens from the late 1800s was similar to the distribution of coyote remains older than 300 BP. Specifically, coyotes extended east to

Mississippi and Ohio Rivers and west through California and the arid west (Figure 2). These data indicate that that coyotes' range in the late-1800s reflected a longstanding geographic distribution that formed well before the 1700s, not a recent westward expansion. This contradicts widely-cited descriptions of the historical distribution of coyotes (Figure 1), which suggest that California and the Rocky Mountains as areas that were colonized by coyotes as recently as the 19<sup>th</sup> and 20<sup>th</sup> centuries (Moore and Parker 1992, Parker 1995, Levy 2012). Instead, the historical distribution of coyotes areas where non-forested habitats (e.g., grassland, prairie, desert) dominate the climax vegetation, more closely corresponding to earlier range descriptions by Nowak (1978, 1979, 2002) and Young and Jackson (1951). The Holocene distribution of coyotes in Mesoamerica remains unclear due to the relatively small number of published historical specimens available from this area.

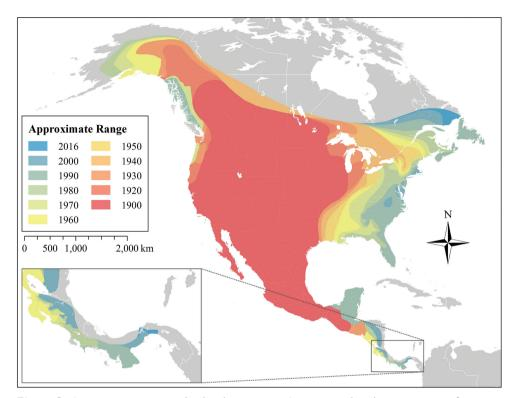
#### Contemporary expansion (1900–2016)

Combining museum records and regional coyote literature, we created a detailed continent-wide description of coyote range expansion at 10 year intervals (Figure 3). This map consolidates previous efforts and corrects popular misconceptions about the magnitude of coyotes' expansion in the west. Additionally, it provides the first account of coyote range expansion at this level of spatial and temporal detail. We offer this as a starting point for future discussions and encourage further improvements to this map wherever local data might become available. Additional research is needed in some areas, particularly Central America and the Mid-Atlantic United States, where historical records are sparse.

#### Discussion

We compiled coyote occurrences from past biological surveys, fossils, zooarchaeological records, and existing literature to document the historical distribution of coyotes throughout the Holocene and reconstruct decade-by-decade range expansion during 1900–2016. Our findings indicate that coyotes historically occupied a larger area of North America than generally suggested in recent literature, more closely matching the historical range presented by Young and Jackson (1951) and Nowak (1978, 1979) than Parker (1995) (Figure 1). Our results closely resemble the written range description by Nowak (1979), which assesses coyotes as having "a wide distribution, primarily in the western half of the continent" prior to European contact, with unknown range limits but extending "at least as far east as southern Wisconsin, northwestern Indiana, western Arkansas, and central Texas."

The distribution of excavated coyote remains 10,000–300 BP matches the distribution of preserved coyote specimens collected between 1850 and 1899 almost identically, suggesting that the geographic range of coyotes in the late 1800s had already been



**Figure 3.** Coyote range expansion by decade, 1900–2016. Ranges are based on occurrence of museum specimens, peer-reviewed literature with associated specimens or photographs, and reports from state wildlife management agencies. The distribution of coyotes between the Yucatán Peninsula and Nicaragua is coarsely depicted due to the paucity of available data, representing the earliest confirmed occurrence. All referenced materials are listed in Suppl. material 1.

established prior to the 1700s. This same spatial pattern emerged when FAUNMAP data were subdivided in other ways, suggesting that this was not an artifact of how we defined our time intervals. Importantly, Holocene coyote remains ≥4,000 BP showed the same general pattern presented in Figure 2, confirming the presence of coyotes as far east as Arkansas and central Texas, as far south as the Yucatán Peninsula, and as far west as California. These records predate the rise of North and Central American civilizations with large permanent settlements (e.g., Olmec, Aztec, Mayan, Mississippian) (Kuiper 2010), suggesting that coyotes were widely distributed throughout the Holocene independent of large-scale land use change by Pre-Columbian civilizations.

Excavated coyote remains and 19<sup>th</sup> century museum records occurred throughout most non-forested habitats in North America. These specimen records show that coyotes occurred in the Rocky Mountains and Arid West throughout the Holocene, contradicting the proposed western expansion of coyotes during the late-1800s (Parker 1995), although there was a smaller expansion into forests of the Pacific Northwest in the early 1900s.

The distribution of excavated remains includes four notable outliers, warranting further discussion: one in southern Florida, one in New Brunswick, and two on the Yucatán Peninsula. Although we consider the New Brunswick sample questionable, the Florida and Yucatán specimens might reflect historical range dynamics of coyotes. The Florida record is dated to the early Holocene, but its estimated range age overlaps with the late Pleistocene as well. Coyote fossils from this geological epoch have been documented across the Florida peninsula (Graham and Lundelius 2010), which was previously dominated by grassland ecosystems (Feranec and MacFadden 2000, Feranec 2004). This record likely reflects coyote occurrence in the late Pleistocene, or misidentified red wolf remains from the early Holocene. Alternatively, it might indicate that coyotes briefly persisted in the savannah habitats of southern Florida after forest habitats arose elsewhere in eastern North America. The New Brunswick record is much younger, referring to mandibles found in a Native American shell midden from the year  $830 \pm 65$  BP. While this is possible that these remains represent an extreme eastern distribution of coyotes in the past (Stewart 1976), we suspect that they may be misidentified remains from domestic dogs, which were also found on site and appear in similar deposits from New England (Ingraham 2011).

The two Yucatán specimens, both noted by Hidalgo-Mihart et al. (2004), suggest a historical presence of coyotes in parts of Central America, and possible range expansion associated with Mayan land use and deforestation. The westerly record is dated to the early Holocene (Arroyo-Cabrales and Alvarez 2003), suggesting a longstanding presence of coyotes in the area (Hidalgo-Mihart et al. 2004). This record occurs near relatively open habitat along the western coast of the Yucatán Peninsula (Ramankutty and Foley 2010), possibly facilitating their historical presence there. The eastern record is much younger, associated with Postclassic Mayan ruins in Belize (Emery 1999), and may indicate that coyotes existed in areas deforested by the Maya civilization (Hidalgo-Mihart et al. 2004). Interestingly, written accounts noted by Monge-Nájera and Morera Brenes (1987) and Hidalgo-Mihart et al. (2004) spatially coincide with areas that most heavily cultivated and deforested prior to European contact (Cook et al. 2012).

We cannot definitively assess the Holocene southern limit of coyotes due to paucity of data in Central America. However, we generally agree with Hidalgo-Mihart et al. (2004) that coyotes may have existed in naturally occurring open habitats and Pre-Columbian agricultural areas of Central America prior to the 1500s based on available records, contrasting earlier descriptions (Young and Jackson 1951). We hypothesize that the southern distribution of coyotes might have fluctuated during the Holocene, with populations extending eastward across the Yucatán Peninsula and southward along the Pacific coast of Central America in periods when barriers of forested habitat were broken, either naturally or by agricultural activities of Mesoamerican civilizations. Additional research is needed to clarify their historical distribution of coyotes south of Mexico, but all available evidence suggests that this species was restricted to habitats north of the Nicoya Peninsula in northwestern Costa Rica until the mid-1900s (Vaughan 1983).

Our map of coyote records from 1900-2016 shows how and when coyotes expanded their range into forested biomes. Agriculture was widespread in these previously forested

regions by 1900, so this more open, fragmented landscape presumably aided their expansion, although Kays et al. (2008) note that eastern coyotes now occur in large forested wilderness, and thus are not reliant on open habitats. Our map also reflects the relatively rapid colonization of the northeast in comparison with the southeast, which Kays et al. (2010) suggested was due to higher levels of wolf introgression allowing a more rapid evolution of larger body size. More recently, VonHoldt et al. (2016) showed that wolf genes associated with body size have been positively selected for in eastern coyotes, and rapidly spread throughout the eastern population. Coyotes now occur through eastern North America, and are now expanding to isolated islands with recent sightings in the Florida Keys (Greene and Gore 2013) and Long Island, New York (Weckel et al. 2015).

Although coyote range expansion into eastern Canada has been well studied (Crête and Desrosiers 1995, Crête et al. 2001, Patterson and Messier 2003, Chubbs and Phillips 2005), historical reasons for the northward expansion of coyotes into western Canada and Alaska described in the literature remain sparse. This early northwestern expansion is generally attributed to land clearing and refuse left by settlers during the gold rushes of the late 1800s (Gier 1975, Moore and Parker 1992). This explanation appears chronologically appropriate, but it is doubtful that these disturbances alone would provide coyotes with enough momentum to establish resident populations in western Canada and further colonize southeastern Alaska in the 1900s. Interestingly, coyotes have now established at least one breeding population in the Taiga Shield ecozone, near Yellowknife, Northwest Territories (Cluff 2006). It is unclear whether this population extends into undeveloped areas, or if it is restricted to disturbed habitats (Cluff 2006).

Likewise, coyote expansion southward across Central America is also not well studied. Coyotes rapidly expanded into deforested habitats in eastern Panama (Méndez-Carvajal and Moreno 2014, Hody 2016), and the dense forests of the Darién now represent the last major barrier between coyote populations and South American savannah ecosystems (Hidalgo-Mihart et al. 2004, Méndez-Carvajal and Moreno 2014). However, this barrier may be more permeable than previously thought, especially along the coastlines, raising concerns that coyotes might reach South America in the near future (Hody 2016). If coyotes reach South America, it is likely that the grassland and agricultural habitats in Colombia and Venezuela could support viable populations, unless competition with native carnivores restricts them. Observations in eastern Panama suggests that road construction and agricultural development might facilitate coyote range expansion in previously forested tropical landscapes (Méndez-Carvajal and Moreno 2014, Hody 2016), but we find it improbable that coyotes would expand into intact parts of the Amazon rainforest. Conversely, we speculate that the open habitats of the Andes might offer suitable coyote habitat in such a scenario, and allow further expansion around the Amazon. Regardless of its extent, coyote colonization of South America would be an event of profound ecological significance; barring direct introductions by humans, expansion of a North American predator into South American ecosystems has not been observed since the Great American Biotic Interchange 3 million years ago (Wallace 1876, Simpson 1980, Marshall et al. 1982, Leigh et al. 2014), and its potential effects on native wildlife is entirely unknown.

# Conclusion

The expansion of coyotes across the American continent offers a natural experimental system for assessing ecological questions related to their roles as predators, and evolutionary questions related to their hybridization with dogs and wolves. By collecting and mapping all historical and fossil records of coyotes we were able to correct old misconceptions of their original range, and more precisely map and date their recent expansions. We hope these maps will provide useful context for future research into the ecology and evolution of this incredibly adaptive carnivore.

#### References

- Adams JR, Leonard JA, Waits LP (2003) Widespread occurrence of a domestic dog mitochondrial DNA haplotype in southeastern US coyotes. Molecular Ecology 12(2): 541–546. https://doi.org/10.1046/j.1365-294X.2003.01708.x
- Andelt WF (1987) Coyote predation. In: Novak M (Ed.) Wild furbearer management and conservation in North America. Ontario Ministry of Natural Resources, Toronto, 128–140.
- Arroyo-Cabrales J, Alvarez T (2003) A preliminary report of the late Quaternary mammal fauna from Loltún Cave, Yucatán, México. In: Schubert BW, Mead J., Graham RW (Eds) Ice Age cave faunas of North America. Indiana University Press, Bloomington, 262–272.
- Bekoff M, Gese EM (2003) Coyote (*Canis latrans*). In: Feldhamer B, Thompson C, Chapman JA (Eds) Wild mammals of North America: Biology, management, and conservation. Johns Hopkins University Press, Baltimore, 467–481.
- Berger KM, Gese EM (2007) Does interference competition with wolves limit the distribution and abundance of coyotes? Journal of Animal Ecology 76: 1075–1085. https://doi. org/10.1111/j.1365-2656.2007.01287.x
- Bermúdez SEC (2013) Ticks (Acari: Ixodidae, Argasidae) of coyotes in Panama. Systematic and Applied Acarology 18(2): 112–115. https://doi.org/10.11158/saa.18.2.2
- Chubbs TE, Phillips FR (2005) Evidence of range expansion of eastern coyotes, *Canis latrans*, in Labrador. Canadian Field-Naturalist 119: 381–384. https://doi.org/10.22621/cfn. v119i3.149
- Cluff HD (2006) Extension of Coyote, *Canis latrans*, breeding range in the Northwest Territories, Canada. Canadian Field-Naturalist 120: 67–70. https://doi.org/10.22621/cfn.v120i1.248
- Constable H, Guralnick R, Wieczorek J, Spencer C, Peterson AT, Bart H, Bates J, Cotter G, Hanken J, Moritz C, Simmons N, Trueb L (2010) VertNet: A new model for biodiversity data sharing. PLoS Biology 8: e1000309. https://doi.org/10.1371/journal.pbio.1000309
- Cook BI, Anchukaitis KJ, Kaplan JO, Puma MJ, Kelley M, Gueyffier D (2012) Pre-Columbian deforestation as an amplifier of drought in Mesoamerica. Geophysical Research Letters 39: 2–6. https://doi.org/10.1029/2012GL052565
- Cove MV, Pardo VLE, Spínola RM, Jackson VL, Sáenz JC (2012) Coyote *Canis latrans* (Carnivora: Canidae) Range extension in northeastern Costa Rica: Possible explanations and consequences. Latin American Journal of Conservation 3: 82–86.

- Crête M, Desrosiers A (1995) Range expansion of coyotes, *Canis latrans*, threatens a remnant herd of caribou, *Rangifer tarandus*, in southeastern Québec. Canadian Field-Naturalist 109: 227–235.
- Crête M, Ouellet J-P, Tremblay J-P, Arsenault R (2001) Suitability of the forest landscape for coyotes in norteastern North America and its implications for coexistence with other carnivores. Ecoscience 8: 311–319. https://doi.org/10.1080/11956860.2001.11682658
- Denevan WM (1992) The pristine myth: The landscape of the Americas in 1492. Annals of the Association of American Geographers 82: 369–385. https://doi. org/10.1111/j.1467-8306.1992.tb01965.x
- Emery KF (1999) Continuity and variability in Postclassic and colonial animal use at Lamanai and Tipu, Belize. In: White CD (Ed.) Reconstructing ancient Maya diet. University of Utah Press, Salt Lake City, 61–82.
- Fener HM, Ginsberg JR, Sanderson EW, Gompper ME (2005) Chronology of range expansion of the Coyote, *Canis latrans*, in New York. Canadian Field-Naturalist 119: 1–5. https://doi. org/10.22621/cfn.v119i1.74
- Feranec RS (2004) Geographic variation in the diet of hypsodont herbivores from the Rancholabrean of Florida. Palaeogeography, Palaeoclimatology, Palaeoecology 207: 359–369. https://doi.org/10.1016/S0031-0182(04)00047-1
- Feranec RS, MacFadden BJ (2000) Evolution of the grazing niche in Pleistocene mammals from Florida: Evidence from stable isotopes. Palaeogeography, Palaeoclimatology, Palaeoecology 162: 155–169. https://doi.org/10.1016/S0031-0182(00)00110-3
- Georges S (1976) A range extension of the coyote in Quebec. Canadian Field-Naturalist 90: 78–79.
- Gier HT (1975) Ecology and social behavior of the coyote. In: Fox MW (Ed.) The wild canids. Von Nostrand Reinhold, New York, NY, USA, 247–262.
- Gompper ME (2002) Top carnivores in the suburbs? Ecological by colonization issues raised by colonization of north-eastern North America by coyotes. BioScience 52: 185–190. https://doi.org/10.1641/0006-3568(2002)052[0185:TCITSE]2.0.CO;2
- Graham RW, Lundelius EL (2010) FAUNMAP II: New data for North America with a temporal extension for the Blancan, Irvingtonian and early Rancholabrean. FAUNMAP II Database, version 1.0. http://www.ucmp.berkeley.edu/neomap/use.html [July 29, 2016]
- Greene DU, Gore JA (2013) Coyote (*Canis latrans*) in the Florida Keys. Florida Field Naturalist 41: 126–129.
- Grinnell J, Dixon JS, Linsdale JM (1937) Fur-bearing mammals of California: Their natural history, systematic status and relations to man. University of California Press, Berkeley, 777 pp.
- Hidalgo-Mihart MG, Cantú-Salazar L, González-Romero A, López-González CA (2004) Historical and present distribution of coyote (*Canis latrans*) in Mexico and Central America. Journal of Biogeography 31: 2025–2038. https://doi.org/10.1111/j.1365-2699.2004.01163.x
- Hidalgo-Mihart MG, Contreras-Moreno FM, Pérez-Solano LA, Hernández-Lara C (2013) Primeros registros de coyote (*Canis latrans*) en Campeche, México. Revista Mexicana de Biodiversidad 84: 1012–1017. https://doi.org/10.7550/rmb.33108

- Hill EP, Sumner PW, Wooding JB (1987) Human influences on range expansion of coyotes in the southeast. Wildlife Society Bulletin 15(4): 521–524.
- Hody JW (2016) Canid collision Range expansion by coyotes (*Canis latrans*) and crabeating foxes (*Cerdocyon thous*) in Panama and interpretation of camera trap data. MS thesis, Raleigh, USA: North Carolina State University. https://repository.lib.ncsu.edu/ handle/1840.20/33317
- Ingraham RC (2011) Specialized taphonomies in an eastern Maine shell midden: Faunal analysis of Site 62-8, Holmes Point West, Machias, Maine. MS thesis, Orono, USA: University of Maine. http://digitalcommons.library.umaine.edu/etd/1615
- Kays R, Curtis A, Kirchman JJ (2010) Rapid adaptive evolution of northeastern coyotes via hybridization with wolves. Biology Letters 6: 89–93. https://doi.org/10.1098/rsbl.2009.0575
- Kays RW, Gompper ME, Ray JC (2008) Landscape ecology of eastern coyotes based on large-scale estimates of abundance. Ecological Applications 18: 1014–1027. https://doi. org/10.1890/07-0298.1
- Kimmerer RW, Lake FK (2001) The role of indigenous burning in land management. Journal of Forestry 99(11): 36–41.
- Knowlton FF, Gese EM, Jaeger MM (1999) Coyote depredation control: An interface between biology and management. Journal of Range Management 52: 398–412. https://doi. org/10.2307/4003773
- Kuiper K (2010) Pre-Columbian America: Empires of the New World. Britannica Educational Publishing, New York, 194 pp.
- Laliberte AS, Ripple WJ (2004) Range contractions of North American carnivores and ungulates. BioScience 54: 123–138. https://doi.org/10.1641/0006-3568(2004)054[0123:RC ONAC]2.0.CO;2
- Leigh EG, O'Dea A, Vermeij GJ (2014) Historical biogeography of the Isthmus of Panama. Biological Reviews 89: 148–172. https://doi.org/10.1111/brv.12048
- Levi T, Kilpatrick AM, Mangel M, Wilmers CC (2012) Deer, predators, and the emergence of Lyme disease. Proceedings of the National Academy of Sciences 109: 10942–10947. https://doi.org/10.1073/pnas.1204536109/-/DCSupplemental.www.pnas.org/cgi/ doi/10.1073/pnas.1204536109
- Levy S (2012) Rise of the coyote: The new top dog. Nature 485: 296–297. https://doi. org/10.1038/485296a
- Lucas SG, Alvarado GE, Vega E (1997) The Pleistocene mammals of Costa Rica. Journal of Vertebrate Paleontology 17: 413–427. https://doi.org/10.1080/02724634.1997.10010985
- Macdonald DW, Sillero-Zubiri C (2004) The biology and conservation of wild canids. Oxford University Press Inc., New York, 450 pp. https://doi.org/10.1093/acprof:o so/9780198515562.001.0001
- MacDonald SO, Cook JA (2009) Recent mammals of Alaska. University of Alaska Press, Fairbanks, 387 pp.
- Marshall LG, Webb SD, Sepkoski JJ, Raup DM (1982) Mammalian evolution and the Great American Interchange. Science 215: 1351–1357. https://doi.org/10.1126/science.215.4538.1351

- Meachen JA, Janowicz AC, Avery JE, Sadleir RW (2014) Ecological changes in coyotes (*Canis latrans*) in response to the Ice Age megafaunal extinctions. PLoS ONE 9: e116041. https://doi.org/10.1371/journal.pone.0116041
- Meachen JA, Samuels JX (2012) Evolution in coyotes (*Canis latrans*) in response to the megafaunal extinctions. Proceedings of the National Academy of Sciences 109: 4191–4196. https://doi.org/10.1073/pnas.1113788109
- Méndez-Carvajal P, Moreno R (2014) Mammalia, Carnivora, Canidae, Canis latrans (Say, 1823): Actual distribution in Panama. Check List 10: 376–379. https://doi. org/10.15560/10.2.376
- Monge-Nájera J, Morera Brenes B (1987) Why is the coyote (*Canis latrans*) expanding its range? A critique of the deforestation hypothesis. Revista de Biología Tropical 35: 169–171.
- Moore GC, Parker GR (1992) Colonization by the eastern coyote (*Canis latrans*). In: Boer AH (Ed.) Ecology and management of the eastern coyote. Wildlife Research Unit, University of New Brunswick, Fredericton, 23–38.
- Nowak RM (1978) Evolution and taxonomy of coyotes and related *Canis*. In: Bekoff M (Ed.) Coyotes: Biology, behavior, and management. Academic Press, Inc., New York, 3–16.
- Nowak RM (1979) North American Quaternary Canis. Museum of Natural History, University of Kansas, Lawrence, 154 pp.
- Nowak RM (2002) The original status of wolves in eastern North America. Southeastern Naturalist 1(2): 95–130. https://doi.org/10.1656/1528-7092(2002)001[0095:TOSOWI]2.0.CO;2
- Pardi MI, Smith FA (2016) Biotic responses of canids to the terminal Pleistocene megafauna extinction. Ecography 39: 141–151. https://doi.org/10.1111/ecog.01596
- Parker G (1995) Colonization. In: Eastern coyote: the story of its success. Nimbus Publishing, Halifax, 16–35.
- Patterson BR, Messier F (2003) Age and condition of deer killed by coyotes in Nova Scotia. Canadian Journal of Zoology 81: 1894–1898. https://doi.org/10.1139/z03-189
- Peña-Mondragón JL, Castillo Álvarez A, Benítez-Malvido J (2014) Primer registro de coyote (*Canis latrans*) en la región de La Selva Lacandona, Chiapas, México. Acta Zoológica Mexicana 30(3): 696–700.
- Platt SG, Miller BW, Miller CM (1998) First record of the coyote (*Canis latrans*) in Belize. Vida Silvestre Neotropical 7: 139–140.
- Ramankutty N, Foley JA (2010) ISLSCP II Potential Natural Vegetation Cover. In: Hall FG, Collatz G, Meeson B, Los S, Brown de Colstoun E, Landis D (Eds) ISLSCP Initiative II Collection. Oak Ridge National Laboratory Distributed Active Archive Center, Oak Ridge, Tennessee, USA. https://doi.org/10.3334/ORNLDAAC/961
- Sacks BN, Brown SK, Ernest HB (2004) Population structure of California coyotes corresponds to habitat-specific breaks and illuminates species history. Molecular Ecology 13: 1265–1275. https://doi.org/10.1111/j.1365-294X.2004.02110.x
- Simpson GG (1980) Splendid isolation: The curious history of South American mammals. Yale University Press, New Haven, 266 pp.
- Sosa-Escalante J, Hernández S, Segovia A, Sánchez-Cordero V (1997) First record of the coyote, *Canis latrans*, in the Yucatan Peninsula, Mexico. Southwestern Naturalist 42(4): 494–495.

- Stewart FL (1976) Coyote in New Brunswick during prehistoric times. Nature Canada 5: 27. https://doi.org/10.1017/CBO9781107415324.004
- Thornton DH, Murray DL (2014) Influence of hybridization on niche shifts in expanding coyote populations. Diversity and Distributions 20: 1355–1364. https://doi.org/10.1111/ddi.12253
- Van Valkenburgh B, Hertel F (1993) Tough times at La Brea: Tooth breakage in large carnivores of the late Pleistocene. Science 261: 456–459. https://doi.org/10.1126/science.261.5120.456
- Vaughan C (1983) Coyote range expansion in Costa Rica and Panama. Brenesia 21: 27-32.
- vonHoldt BM, Kays R, Pollinger JP, Wayne RK (2016) Admixture mapping identifies introgressed genomic regions in North American canids. Molecular Ecology 25: 2443–2453. https://doi.org/10.1111/mec.13667
- vonHoldt BM, Pollinger JP, Earl DA, Knowles JC, Boyko AR, Parker H, Geffen E, Pilot M, Jedrzejewski W, Jedrzejewska B, Sidorovich V, Greco C, Randi E, Musiani M, Kays R, Bustamante CD, Ostrander EA, Novembre J, Wayne RK (2011) A genome-wide perspective on the evolutionary history of enigmatic wolf-like canids. Genome Research 21: 1294–1305. https://doi.org/10.1101/gr.116301.110
- Wallace AR (1876) The geographical distribution of animals: With a study of the relations of living and extinct faunas as elucidating the past changes of the earth's surface.
- Weckel M, Bogan DA, Burke RL, Nagy C, Siemer WF, Green T (2015) Coyotes go "bridge and tunnel": A narrow opportunity to study the socio-ecological impacts of coyote range expansion on Long Island, NY pre- and post-arrival. Cities and the Environment 8: 1–28.
- Weeks JL, Tori GM, Shieldcastle MC (1990) Coyotes (*Canis latrans*) in Ohio. Ohio Journal of Science 90(5): 142–145.
- Williams JW, Shuman BN, Webb III T, Bartlein PJ, Leduc PL (2004) Late-Quaternary vegetation dynamics in North America: Scaling from taxa to biomes. Ecological Monographs 74: 309–334. https://doi.org/10.1890/02-4045
- Young SP, Jackson HHT (1951) The clever coyote. University of Nebraska Press, Lincoln, 411 pp.

# Supplementary material I

# Detailed list of references and data sources

Authors: James W. Hody, Roland Kays

Data type: Reference data

Explanation note: List of references used to determine historical extent and regional first-occurrences of coyotes (*Canis latrans*) in North and Central America.

Copyright notice: This dataset is made available under the Open Database License (http://opendatacommons.org/licenses/odbl/1.0/). The Open Database License (ODbL) is a license agreement intended to allow users to freely share, modify, and use this Dataset while maintaining this same freedom for others, provided that the original source and author(s) are credited.

Link: https://doi.org/10.3897/zookeys.759.15149.suppl1

# Supplementary material 2

# Coyote range expansion, 1900–2016

Authors: James W. Hody, Roland Kays

Data type: Geospatial data (shapefile)

Copyright notice: This dataset is made available under the Open Database License (http://opendatacommons.org/licenses/odbl/1.0/). The Open Database License (ODbL) is a license agreement intended to allow users to freely share, modify, and use this Dataset while maintaining this same freedom for others, provided that the original source and author(s) are credited.

Link: https://doi.org/10.3897/zookeys.759.15149.suppl2